

## PLANNED TREE MAINTENANCE

| Tree Works Notification   |                                      |                 | Created   | l By: |            |  |
|---|--------------------------------------|-----------------|-----------|-------|------------|--|
| Public Scrutiny   |                                      |                 | Date:     |       |            |  |
| Tree Works refer  | ence nur                             | nber and sched  | ule title |       |            |  |
| Wards included y  | Wards included within planned works: |                 |           |       |            |  |
|   | within pic                           |                 |           |       |            |  |
| Abbey   |                                      | East Chestertor | า         |       | en Ediths  |  |
| Arbury  |                                      | Kings Hedges    |           | Rom   |            |  |
| Castle  |                                      | Market          |           |       | pington    |  |
| Cherry Hinton   |                                      | Newnham         |           | West  | Chesterton |  |
| Coleridge   |                                      | Petersfield     |           |       |            |  |
| Within following Council service areas:  Highways Housing Parks |                                      |                 |           |       |            |  |
| Size of schedule  | - based                              |                 | ees incl  |       |            |  |
| Small   |                                      | Medium          |           | Large |            |  |
| ( < 10 trees)   |                                      | (11 - 50 trees) |           |       | O trees)   |  |
| Brief description of the works                                  |                                      |                 |           |       |            |  |
|   |                                      |                 |           |       |            |  |
|   |                                      |                 |           |       |            |  |
|   |                                      |                 |           |       |            |  |
|   |                                      |                 |           |       |            |  |
|   |                                      |                 |           |       |            |  |
|   |                                      |                 |           |       |            |  |
|   |                                      |                 |           |       |            |  |
|   |                                      |                 |           |       |            |  |
|   |                                      |                 |           |       |            |  |
|   |                                      |                 |           |       |            |  |
|   |                                      |                 |           |       |            |  |
|   |                                      |                 |           |       |            |  |

PO Box 700, Cambridge, CB1 0JH

www.cambridge.gov.uk • Switchboard: 01223 457000

#### **Tree Works Notification**

For tree works submitted under a 'Tree Works Notification' I refer you to Policy GM3 of the Cambridge City Council Citywide Tree Strategy 2016-2026 Part 2:

"All planned tree works will be published on the Council website and through site notices for the community to access at least 20 working days before implementation. The council sees this as an important tool for communicating to the local community about tree work planned for their area and the reasons why the works are necessary." https://www.cambridge.gov.uk/tree-strategy

The notification period will run for 20 days from the date of publication of the schedule.

The majority of the works contained within these schedules consists of minor pruning to address health and safety issues, or more significant works to remove trees that are obviously dead, dying or diseased, or replacement planting for trees that have been removed.

A brief outline of the planned works can be found in the table shown above however; full details of the planned works can be found within the attached schedules and maps.

Please note: where trees are due to be felled, these are marked on site with green tape.

### **Public Scrutiny**

For tree works submitted for 'Public Scrutiny' A brief outline of the planned works which we wish to be publicly scrutinised can be found within the attached schedules and maps which will be available for ten working days following the date of publication.

The planned works could involve either removing healthy trees over 75mm in diameter as measured at 1.5m above ground level and/or any tree work or batch of works that will have a significant impact on the landscape character of an area as assessed by an arboricultural officer. This will include crown reductions of over 30% in branch length on trees that have not previously been reduced.

The table above provides details of the works which are open for public scrutiny, please note that some tree works schedules may contain other works in other service areas than those open to this level of scrutiny. The following details only relate to the significant works considered for scrutiny. Please note: where trees are

due to be felled, these are clearly marked on site with green tape.

I refer you to Policy GM5 of the Cambridge City Council <u>Citywide Tree Strategy</u> 2016-2026 Part 2:

"When considering tree works on City Council land, the Council will invite resident and stakeholder comment regarding the following kinds of work:

- a) Any tree work which will have a significant impact on the character of an area.
- b) Felling healthy trees of over 75mm diameter"

If you wish to make a comment about any of the works proposed, please submit them via this link: <u>Comment on a tree work schedule</u>. All unresolved objections to tree work subject to public scrutiny will be determined by the relevant Executive Councillor.



#### ARBORICULTURAL WORKS ORDER

Sheet: 1 of 16

Works Order

02285

Item Ref:

Location:

LWO August 24

Order no/ref: Contract/Client Ref:

Item created: 03 September 2024

Priority of works: Start on/after: Complete by:

Site type:

| Tree/Item code                | Species/Work required  | Rate     | Quantity        | Cost |
|-------------------------------|--|----------|-----------------|------|
| Accordia (ACCGS)              |  |          |                 |      |
|                               | Beech (Common) (Fagus sylvatica) (///exist.lies.loss) deadwood - Remove significant dead and dying wood from canopy. |          | 1 tree          | 0.00 |
| - Нарр                        | by to see deadwood pile created near base of tree.   |          |                 |      |
| SgI/124 (020740)<br>RDW Rem - | Beech (Common) (Fagus sylvatica) (///boom.bleat.gain) deadwood - Remove deadwood from upper canopy.                  |          | 1 tree          | 0.00 |
| Ashbury Close (ASHE           | BUD), Coleridge  |          |                 |      |
| SgI/57 (190064)<br>CRG C/R -  | Prunus (Wild Cherry) (Prunus avium) s/o 79 garden (///flute. gardenside by 3-4M                                      | radar.sl | eeps)<br>1 tree | 0.00 |
| Campkin Road (CAM             | PKR), Kings Hedges   |          |                 |      |
| SgI/128 (222852)              | Prunus (Wild Cherry) (Prunus avium) o/s 1-33 morello place (///desk.recent.ended)                                    |          |                 |      |
| RFR Rem -                     | tree for replant   |          | 1 tree          | 0.00 |
| SgI/130 (222836)<br>RFR Rem - | Prunus (Unspecified) (Prunus species) o/s 1-33 morrello place (///slice.jazzy.charmingly) tree for replant           | Э        | 1 tree          | 0.00 |

#### Cherry Hinton Hall (CHERRN), Cherry Hinton

Grp/13 (507620) Various species (Various species) (///asset.icon.papers)

\$WR Recommended Works - see Comments (x 10 tree) - Prune back
overgrown trees and shrubs from Heatherfield building. Leave face
of hedge flat with black iron fence.

10 trees

Best access is from Walpole Road.



## ARBORICULTURAL WORKS ORDER

Sheet: 2 of 16 Works Order

Item Ref: 02285

| Tree/Item code              | Species/Work required Rate  | Quantity         | Cost |
|-----------------------------|---|------------------|------|
|                             |   |                  |      |
| Elfleda Road Allotr         | nents (ELFLES), Abbey   |                  |      |
|                             | Maple (Sycamore) (Acer pseudoplatanus) (///film.activism.galaxy) or ivy at base of tree clear base of tree for inspection - deadwood  | 1 tree<br>1 tree | 0.00 |
| Glisson Road (GLIS          | SR), Petersfield  |                  |      |
| SgI/1 (028000)<br>RTB Rem   | Sea Buckthorn (Willow Leaved) (Hippophae salicifolia 'Streetwise') (///tracks.editor.pace) ove epicormics to the first true branch    | 1 tree           |      |
| Highdene Road (HI           | GHDS), Cherry Hinton  |                  |      |
| SgI/19 (150040)<br>CRB C/R  | Ash (Manna) (Fraxinus ornus) r/o 18-22 01871 (///cheer.dark.beats) - to clear building by - 2m  | 1 tree           | 0.00 |
| Lichfield Road (LIC         | CHFS), Coleridge  |                  |      |
| SgI/161 (184856)<br>RPC Rem | Lime (Caucasian) (Tilia x euchlora) o/s 247-253 (///than.loss.kite) - epicormics  | 1 tree           | 0.00 |
| SgI/164 (184892)            | Ash (Common) (Fraxinus excelsior) grass area r/o 237/239 (///busy.puppy.covers)   |                  |      |
|                             | vn lift to 3m - to clear building by 1-2m   | 1 tree<br>1 tree | 0.00 |
| Sgl/166 (184896)            | Lime (Caucasian) (Tilia x euchlora) grass area r/o 233/235  | i tiee           | 0.00 |
| CL3 Crov                    | (///liver.eager.shirt)<br>vn lift to 3m   | 1 tree           |      |
| Logans Way (LOGA            | NW), East Chesterton  |                  |      |
| SgI/105 (009360)            | Willow (Golden Weeping) (Salix x sepulcralis var. chrysocoma)   |                  |      |
|                             | <ul><li>(///ships.fever.sweat)</li><li>height by - Reduce stem growing towards bridge side by 3m</li><li>w current knuckle.</li></ul> | 1 tree           | 0.00 |

- Repollard remainder of the tree.



## ARBORICULTURAL WORKS ORDER

Sheet: 3 of 16

Works Order

| Tree/Item code Species/Work required  | Rate             | Quantity            | Cost         |
|---|------------------|---------------------|--------------|
| Queens Road (QUEENR), Newnham   |                  |                     |              |
| Sgl/50 (283284) Lime (Caucasian) (Tilia x euchlora) (///pitch.hero.pur<br>RFR Rem - tree for replant  | mps)             | 1 tree              | 0.00         |
| Rush Grove (RUSHGR)   |                  |                     |              |
| SgI/2 (150008) Prunus (Fastigiate Cherry) (Prunus x hillieri 'Spire') grass (///method.month.sugars)  | s o/s block 14-1 | 18                  |              |
| CRB C/R - to clear building by 2m. CRL C/R - to clear lamp by 0.5-1m 1m.  |                  | 1 tree<br>1 tree    | 0.00<br>0.00 |
| SgI/3 (150020) Sorbus (Whitebeam) (Sorbus aria) r/o block 14-18 (///c CRB C/R - to clear building by 2m.  | camera.hangs.r   | ritual)<br>1 tree   | 0.00         |
| Sgl/6 (150034) (Morus nigra) r/o block 14-18 (///sums.rungs.forces) CL2.5 Crown lift to 2.5m BRANC Reduce specified branch by - Reduce the two poorly attached stems by 3-4m. |                  | 1 tree<br>1 tree    |              |
| SgI/10 (150096) Maple (Sycamore) (Acer pseudoplatanus) o/s 8-12 (// CRB C/R - to clear building by 2-4m. Take limbs into mainstem if necessary.                               | /kept.flag.code  | es)<br>1 tree       | 0.00         |
| SgI/11 (150100) Maple (Sycamore) (Acer pseudoplatanus) o/s 8-12 (// CRB C/R - to clear building by 3m. Lift and prune back where necessary.                                   | /views.chips.w   | rings)<br>1 tree    | 0.00         |
| SgI/12 (150092) Lime (Unspecified) (Tilia species) o/s 27 Sunmead Wal<br>CL3 Crown lift to 3m   | lk (///builds.fo | oam.smug)<br>1 tree |              |
| Sgl/13 (150088) Apple (Unspecified) (Malus species) o/s 26 Sunmead w (///hopes.clues.worm)  RFR Rem - tree for replant - Blue car is owned by no.26.                          | ralk             | 1 tree              | 0.00         |
| please grind out walnut sapling in tree pit too.  |                  |                     |              |
| Sgl/15 (150080) Apple (Flowering Crab) (Malus x purpurea) o/s 25 (/// CRT C/R - by - take out top 3m of canopy.   | /jungle.hunt.tr  | ees)<br>1 tree      | 0.00         |
| SgI/18 (150108) Thorn (Unspecified) (Crataegus species) opp 6 (///we CL2.5 Crown lift to 2.5m - over pavement   | eds.occurs.clou  | d)<br>1 tree        |              |
| SgI/22 (150136) Prunus (Flowering Cherry) (Prunus 'Tai Haku') o/s 24 (RDW Rem - deadwood  | ///rods.placed   | l.ridge)<br>1 tree  | 0.00         |



#### ARBORICULTURAL WORKS ORDER

Sheet: 4 of 16 Works Order

Item Ref: 02285

| Tree/Item code | Species/Work required | Rate | Quantity | Cost |
|----------------|-----------------------|------|----------|------|
|----------------|-----------------------|------|----------|------|

Sgl/23 (150132) Apple (Flowering Crab) (Malus x purpurea) o/s 24 (///lodge.cracks.bolt)

BRANC Reduce specified branch by - Remove low branch growing over 1 tree

parking bay into main stem, due to cracking.

SgI/24 (150128) Apple (Flowering Crab) (Malus x purpurea) o/s 22 (///assist.social.forget)

BRANC Reduce specified branch by - remove low branch over parking bay

1 tree

into main stem.

Russell Street (RUSSES), Market

SgI/1 (981892) Pear (Unspecified) (Pyrus species) on corner (///rams.spaces.chops)

CL5 Crown lift to 5m 1 tree

CRT C/R - by Reduce remaining by 2-3m all round. 1 tree 0.00 CRL C/R - to clear lamp by 0.5-1m - Remove all vegetation around 1 tree 0.00

street light.

Expenditure code analysis:-

Expenditure code not specified

Schedule item analysis :-

| CRB  | C/R - to clear building by    | 6 trees @ 0.00 |
|------|-------------------------------|----------------|
| CRG  | C/R - gardenside by           | 1 tree @ 0.00  |
| CRHG | C/R - height by               | 1 tree @ 0.00  |
| CRL  | C/R - to clear lamp by 0.5-1m | 2 trees @ 0.00 |
| CRT  | C/R - by                      | 2 trees @ 0.00 |
| RDW  | Rem - deadwood                | 4 trees @ 0.00 |
| RFR  | Rem - tree for replant        | 4 trees @ 0.00 |
| RPC  | Rem - epicormics              | 1 tree @ 0.00  |
|      |                               |                |

Issued by:

Kenny McGregeor



Sheet: 5 of 16



This map is reproduced from Ordnance Survey material with the permission of Her Majesty's Stationery Office (c) Crown copyright.
Unauthorised reproduction infringes Crown copyright and may lead to prosecution or civil proceedings." Cambridge City Council (Licence No. 100019730) 2006.



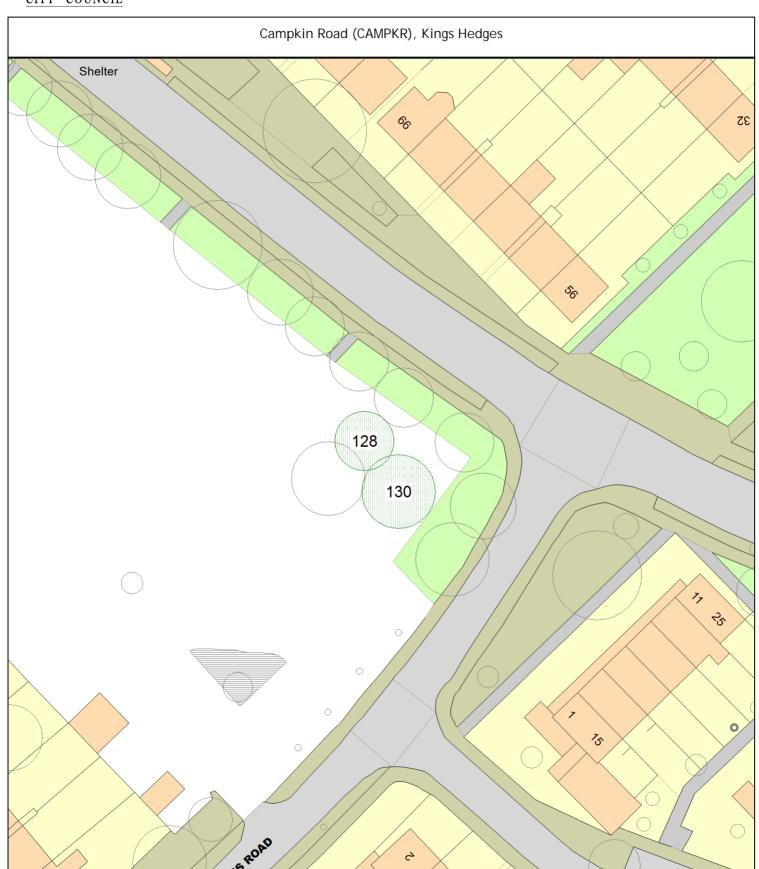
Sheet: 6 of 16

Item Ref: 02285





Sheet: 7 of 16



This map is reproduced from Ordnance Survey material with the permission of Her Majesty's Stationery Office (c) Crown copyright.
Unauthorised reproduction infringes Crown copyright and may lead to prosecution or civil proceedings." Cambridge City Council (Licence No. 100019730) 2006.



Sheet: 8 of 16

Item Ref: 02285





Sheet: 9 of 16

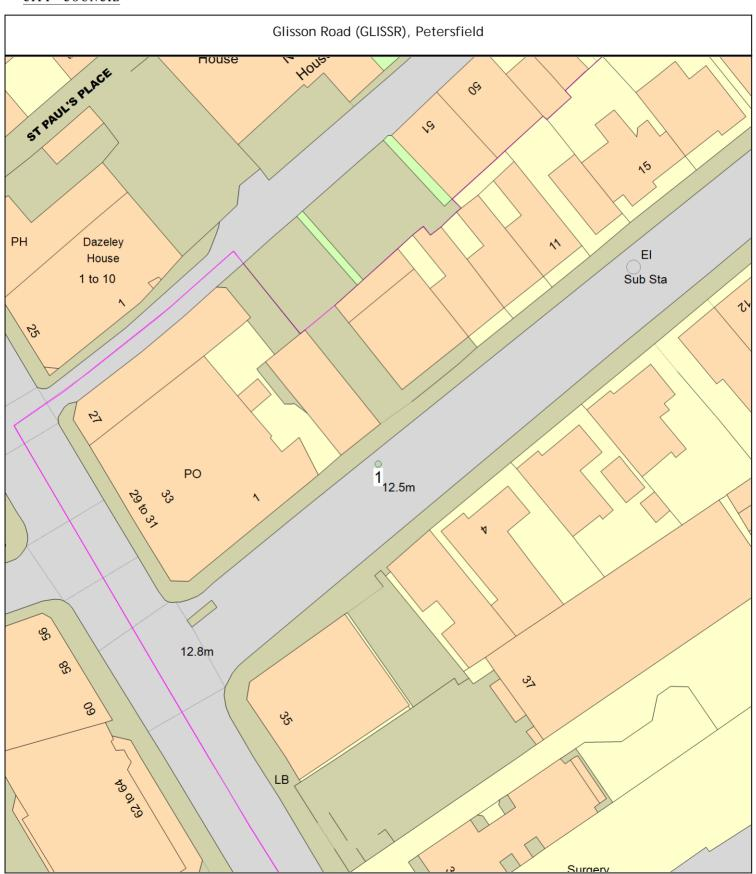
Item Ref: 02285





Sheet: 10 of 16

Item Ref: 02285





Sheet: 11 of 16



This map is reproduced from Ordnance Survey material with the permission of Her Majesty's Stationery Office (c) Crown copyright.
Unauthorised reproduction infringes Crown copyright and may lead to prosecution or civil proceedings." Cambridge City Council (Licence No. 100019730) 2006.



Sheet: 12 of 16

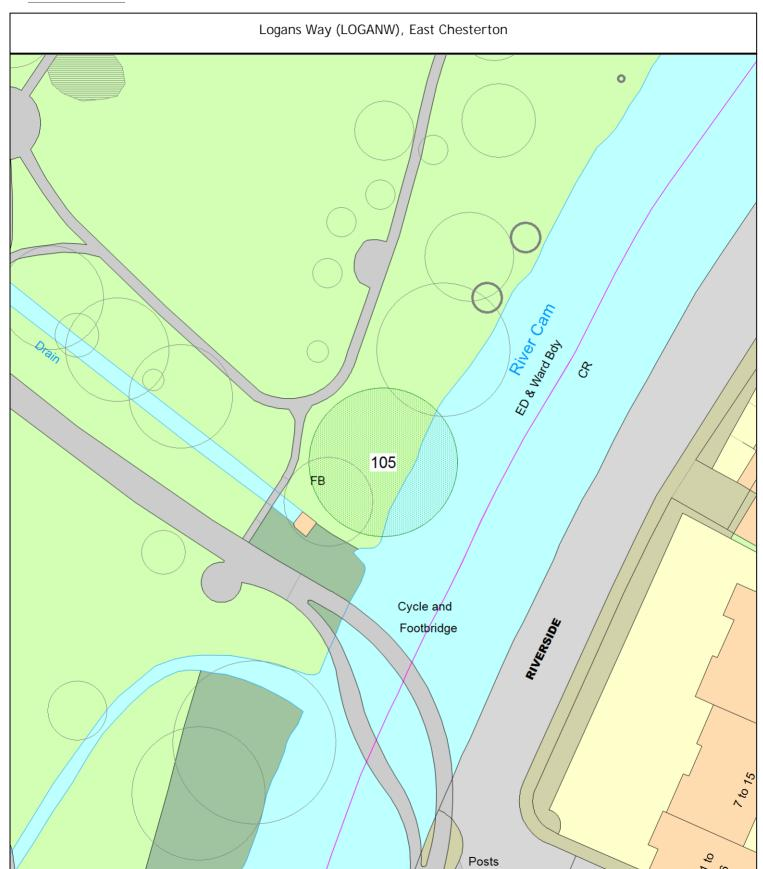


This map is reproduced from Ordnance Survey material with the permission of Her Majesty's Stationery Office (c) Crown copyright.

Unauthorised reproduction infringes Crown copyright and may lead to prosecution or civil proceedings." Cambridge City Council (Licence No. 100019730) 2006.



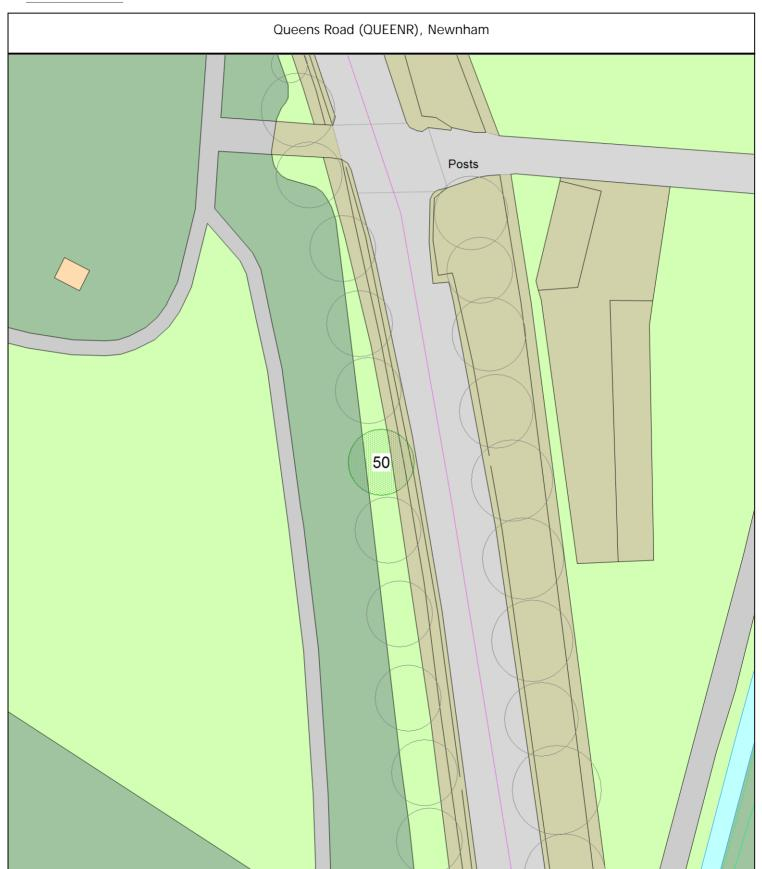
Sheet: 13 of 16



This map is reproduced from Ordnance Survey material with the permission of Her Majesty's Stationery Office (c) Crown copyright.
Unauthorised reproduction infringes Crown copyright and may lead to prosecution or civil proceedings." Cambridge City Council (Licence No. 100019730) 2006.



Sheet: 14 of 16



This map is reproduced from Ordnance Survey material with the permission of Her Majesty's Stationery Office (c) Crown copyright.
Unauthorised reproduction infringes Crown copyright and may lead to prosecution or civil proceedings." Cambridge City Council (Licence No. 100019730) 2006.



Sheet: 15 of 16



This map is reproduced from Ordnance Survey material with the permission of Her Majesty's Stationery Office (c) Crown copyright.

Unauthorised reproduction infringes Crown copyright and may lead to prosecution or civil proceedings." Cambridge City Council (Licence No. 100019730) 2006.



Sheet: 16 of 16



This map is reproduced from Ordnance Survey material with the permission of Her Majesty's Stationery Office (c) Crown copyright.

Unauthorised reproduction infringes Crown copyright and may lead to prosecution or civil proceedings." Cambridge City Council (Licence No. 100019730) 2006.